1 Roman, **Neamt County** 46.9709, 26.90987

2 Bumbești Jiu, Gorj County 45.10254, 23.33685

3 Comănești, **Bacău County** 46.43665, 26.37247

4 Cluj Napoca, Cluj County 46.73443, 23.59463

5 Corabia, **Olt County** 43.78693, 24.48405





6 Slatina,

Olt County

44.4181, 24.32681

7 Mehedinți County





12 Argeș County

44.6541, 24.70408

13 Reviga, lalomița County 44.71369, 27.08895

14 Orăștie, Hunedoara County 47.10077, 21.84478

15 Oradea, **Oradea County** 47.10077, 21.84478



16 Videle, **Teleorman County** 44.25657, 25.51968

17 Odorheiu Secuiesc, Harghita County 46.31986, 25.27993

18 Sălaj County

19 Râmnicu Vâlcea, Vâlcea County 45.07869, 24.38735

46.94575, 23.37228

20 Râmnicu Sărat, **Buzău County** 45.38428, 27.06543





22 Baia Mare, Maramureș County 47.64199, 23.52258

23 Amara, Ialomița County 44.61228, 27.31447

24 Brașov County

45.46291, 25.56487 **25** Olt county

44.34786, 24.04589





26 Galați County

27 Anina,

46.10964, 28.01037

45.04887, 21.86567

28 Harghita County

29 Galați County

30 Bihor County

46.12411, 25.85651

45.55962, 27.51401

44.4181, 24.32681























































CENTRUL CEH

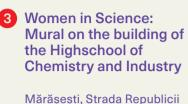
ČESKÉ CENTRUM

This map is the result of Protect Public Space, a project which began as an Instagram page in 2017 and has since

By the side of the roads at the entrance to Romanian towns and counties are extraordinary and varied welcome signs.







1 Concrete Origami:

A rooftop over

2 Rhomboid House:

A family house with

a traditional pattern

Zărnești, Strada Mare 74

volumetric tiles creating

Măldăeni, 44.11902, 24.91919

a public well

Mărășești, Strada Republicii nr. 74, early 70s.







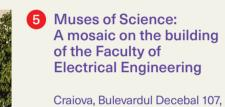








Slobozia, Bulevardul Chimiei 10, authors: Ion Stendl, D. Rădulescu and Costel Badea, 1975



Craiova, Bulevardul Decebal 107, late 60´s

6 Fashion House: A mural on a former textile factory

Sighișoara, Strada Târnavei 2



7 Berlin's Twin: The (Urania) World Clock Fălticeni, 47.45998, 26.30234, authors: team from Filatură Factory led by Costică Dulgheriu, 1985

8 A Town Reborn: New railway station Orșova, Strada Tufari, late 60's


9 Romanian Star City: A rocket dedicated to Herman Oberth, physicist and engineer considered to be one of the founding fathers of rocketry and astronautics

Mediaș, 46.17209, 24.38468

















10 The Fortress of Bukovina: 8x4 metres mosaic

> Administrative Palace, Suceava, Strada Ștefan cel Mare 36, author: Gheorghe Popescu, 1971



Vaslui, Strada Ștefan cel Mare, 46.63489, 27.73141, early 70s

12 Water for Everyone! A construction made over a public well

> Drăgășani, 44.67604, 24.25925, 1979

13 The Mecca of Tiles: One of many family houses with tiles

> Teregova, 45.14971, 22.28523, 1982

14 The Sanctuary of Saint Barbara: Mining Tower

> Petroșani-Livezeni, Bulevardul 1 Decembrie 1918, 1980

15 Modernist Stopover: **Bus Terminal**

> Galați, Strada Ana Ipătescu 21, architects: IPTANA Bucuresti Collective, 1968.

16 The Lost Pride of the City: A clock in front of the former Car Appliances and Electric Motors Factory (IAME)

> Sfântu Gheorghe, 45.85612, 25.80704

17 Details Matter: Ventilation Shaft

> Pitești, Strada Stadionului, IPCT București, 70s

















23 97 Meters of Pure **Brutalism: Administrative Palace**

bus stop

Satu Mare, architects: Nicolae Porumbescu, Ludovic Gyure, 1972-1984

Urbanism at its Best: Towers of central heating system in the Hipodrom neighbourhood

Brăila, Strada Pietății, corner of the Cemetery of Saint Constantin and Helena, architect: Ștefan Cocioabă, early 70s

25 Nicolae and Elena?

A mosaic on the former textile factory Armonia, urban legend says that it is a depiction of Nicolae and Elena Ceaușescu, Botoșani, Bulevardul Mihai Eminescu 6

26 New Architecture for a New City: **Consproiect Building**

> Ploiești, Strada Maramureș 12, vh





















18 A Splash of Colour: A mosaic in the foyer of the former paint factory

Timișoara, Splaiul Peneș

Curcanul 3

1967-1968.

An Abandoned Legend: Mosaic in a swimming pool of Hotel Neptun

Neptun-Olimp, Strada Trandafirilor, architect: Virginia Petrea, artist: George Tiutin,

Ironman/Ironwoman: A decoration on the metal factory MESA

Salonta, Strada György Kulin 39, made by an unknown female engineer, late 60's

21 The Cones of Dunshire: An extraordinary rural

Grivița, 44.73226, 27.29904

22 Women in Industry: A feminist mosaic

> Giurgiu, Bulevardul București 351, authors: EP, GH



27 Modernism in the **Mountains:** Interior of the railway station Băile Tușnad, Strada Gării, early 70s

37

15

27

13

18

18

4



Dumbrava Cemetery Buzău, Aleea Dumbrava

Timeless Aliens of the 29 Szekely Land: Abstract mosaic

> Miercurea Ciuc, Piața Majlath Gusztav Karoly, artist: Árpád Márton, 1973

30 The Visible Past: Pollution from the former carbon black factory on a building

Copșa Mică, 46.1117, 24.22843

31 A Monument for **Movement: The Sports** Hall

> Bacău, Strada Stadionului 1 architects: A. Migala, Gh. Chira, S. Rotman and L. Weintraub, 1975











32 50 Years of Tradition: **Mosaic on the Arctic** factory

25

39

(1)

34

3

31

20

28

38

13

35

46

1

44

29

4 23

26

1

28

26

50

16

43

31

6

9

19

6

7

33

Găești, 44.71328, 25.35172, 1968

- **33** Brought Back to Life by the Czech Centre: Cinemascop
- Eforie Sud, Strada Tudor Vladimirescu 2, 60's
- **34** Perfect 10: A wall sculpture of five-time Olympic gold medalist Nadia Comăneci

Onești, 46.25417, 26.76777

The Superhero Miner (The Stakhanov of Motru): A sculpture and a fountain dedicated to the recently opened coal mines

Motru, Calea Severinului 17, 1960

B6 Next Stop > Tiles: Railway station situated in an important railway junction

Piatra-Olt, 44.36787, 24.2551





Editors: Roberta Curcă, Jakub Charousek, Sorina Neaga, Robin Ujfaluši Idea: Roberta Curcă, Jakub Charousek, František Zachoval Graphic design: Serioja Bocsok Photography and photo-editing: Roberta Curcă, Jakub Charousek, František Zachoval, Viorela Strat, Diana Paun, Vilmos Koter, Vlad Dumitru Proofreading: Michael Bird Printed at: Master Print Super Offset

> f 0 0



PETERKA PARTNERS THE CEE LAW FIRM













37 The Sun City: An abandoned experimental solar (zero energy) house initiated by Elena Ceaușescu

> Câmpina, 45.14286, 25.73414, 1974

38 The Rural Superhero: A sculpture of a women with a pitcher

Grindu, 44.76968, 26.91114

The Czech Centre Bucharest is a cultural centre that promotes the image of the Czech Republic in Romania and supports the development of Czech-Romanian relations in all fields of culture, science, education, commerce

and tourism. The events and programs of the Czech Centre aim not only to familiarise the Romanian public with the Czech society and culture, but also to offer a set of projects that reflect

educational, artistic and social values in Bucharest and the rest of the country,

by promoting and supporting the growth of the Romanian cultural scene.

> facebook.com/centrulceh @protectpublicspace @border_marks_archive



